

Victorian Certificate of Education 2016

SUPERVISOR TO ATTACH PROCESSING LABEL HERE	

			Letter
STUDENT NUMBER			

GEOGRAPHY

Written examination

Friday 11 November 2016

Reading time: 3.00 pm to 3.15 pm (15 minutes) Writing time: 3.15 pm to 5.15 pm (2 hours)

QUESTION AND ANSWER BOOK

Structure of book

Number of questions	Number of questions to be answered	Number of marks
8	8	80

- Students are permitted to bring into the examination room: pens, pencils, highlighters, erasers, sharpeners, rulers, coloured pencils, water-based pens and markers.
- Students are NOT permitted to bring into the examination room: blank sheets of paper and/or correction fluid/tape.
- No calculator is allowed in this examination.

Materials supplied

- Question and answer book of 12 pages.
- · Data book.
- Additional space is available at the end of the book if you need extra paper to complete an answer.

Instructions

- Write your **student number** in the space provided above on this page.
- All written responses must be in English.

At the end of the examination

• You may keep the data book.

Students are NOT permitted to bring mobile phones and/or any other unauthorised electronic devices into the examination room.

Instructions

Answer all questions in the spaces provided. Refer to the data book as indicated.

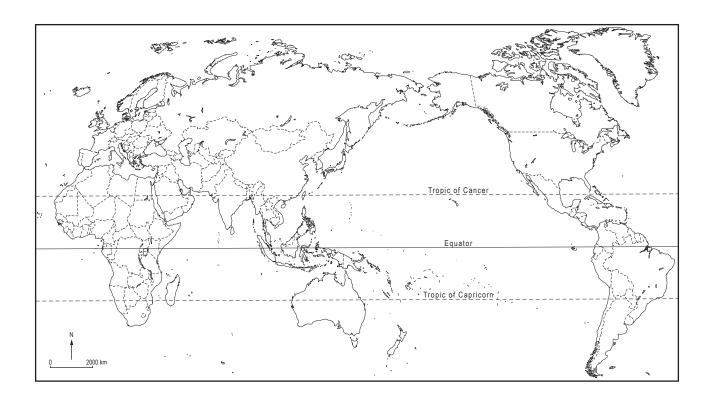
Use Figure 1 on pages 2 and 3 of the data book when responding to Questions 1 and 2.

	Ose 1 igure 1 on pages 2 and 3 of the data book when responding to Questions 1 and 2.	
Que	estion 1 (3 marks)	
a.	Tick (\checkmark) the correct box.	
	A change in land use from salt pans in 1980 to urban housing in 2016 has occurred at which location?	1 mark
	840850	
	833850	
	828827	
	840846	
b.	Using map evidence, suggest how a natural characteristic appears to have restricted a change in land use in map grid square 8383.	2 marks
		-
		-
		-
		-
Oue	estion 2 (4 marks)	
	satellite image in Figure 1b is an example of spatial technology.	
	cribe one way in which the information from spatial technology, such as satellite imaging, ld assist in managing land use change.	
cou	d assist in managing land use change.	
		-
		-
		-
		-
		-
		-
		-

	tion 3 (8 marks) ify the location of your selected area of fieldwork.	_
-	State the land use change investigated at your selected area of fieldwork.	1 ma
	For your selected area of fieldwork, outline a natural characteristic that has influenced, or is likely to influence, land use change.	3 ma
-		_
-		_
	Identify and assess one impact of land use change at your selected area of fieldwork on its surrounding region.	- 4 ma
-		_
-		_
-		_

Question 4 (15 marks)

Using the outline map below, locate and name a specific location where either deforestation or desertification has occurred or is occurring. Use the correct conventions to complete the map.
 3 marks



For each of the following, describe one impact of your selected process at the specific location mapped in part a.	12 marks
The environment	
	-
	-

•	Economic activity
_	
_	
_	
•	Social conditions
_	
_	
_	
_	
_	
_	
_	
_	

Ouestion	5	(10)	marks)	۱

Using an appropriate criterion, evaluate the effectiveness of a global response to the process of melting glaciers and melting ice sheets.		

Use Figure 2 on pages 4 and 5 of the data book when responding to Question 6.

Question 6 (5 marks)		
Describe the changes in the crude birth rates and crude death rates between 1986 and 2016.		

Question 7 (23 marks)
Name a country with 6	е

Name a country with either a gro	owing population o	or an ageing population.
----------------------------------	--------------------	--------------------------

	ibe the nature of an issue and challenge faced by this population.	6 ma
Outlin	e the world regional context of this population issue and challenge.	5 ma

ssue and challeng				6 m
Compare the effe	rtiveness of the tw			
Compare the effe	ctiveness of the tw	vo strategies explair		6 m
Compare the effe	ctiveness of the tw			
Compare the effe	ctiveness of the tw			
Compare the effe	ctiveness of the tw			
Compare the effec	ctiveness of the tw			
Compare the effec	ctiveness of the tw			
Compare the effec	ctiveness of the tw			
Compare the effec	ctiveness of the tw			
Compare the effec	ctiveness of the tw			
Compare the effec	ctiveness of the tw			
Compare the effect	etiveness of the tw			
Compare the effective of the effective o	etiveness of the tw			
Compare the effect	etiveness of the tw			
Compare the effect	etiveness of the tw			

Question 8 (12 marks)

			_
			_
			_
			_
			-
			_
			_
			-
			_
			_
			_
			-
Discuss the sig	ificance of the movement of large n	numbers of people to population change at	-
Discuss the sig	ificance of the movement of large n or the destination of the migrants.	numbers of people to population change at	- - 6 n
Discuss the sig	ificance of the movement of large n or the destination of the migrants.	numbers of people to population change at	- 6 n
Discuss the sig	ificance of the movement of large n or the destination of the migrants.	numbers of people to population change at	- - 6 m
Discuss the sig	ificance of the movement of large n or the destination of the migrants.	numbers of people to population change at	- 6 n
Discuss the sig	ificance of the movement of large n or the destination of the migrants.	numbers of people to population change at	- 6 m -
Discuss the sig	ificance of the movement of large n or the destination of the migrants.	numbers of people to population change at	6 n
Discuss the sig	ificance of the movement of large n or the destination of the migrants.	numbers of people to population change at	6 n
Discuss the sig	ificance of the movement of large n or the destination of the migrants.	numbers of people to population change at	- 6 m
Discuss the sig	ificance of the movement of large n or the destination of the migrants.	numbers of people to population change at	6 m
Discuss the sig	ificance of the movement of large n or the destination of the migrants.	numbers of people to population change at	6 n
Discuss the sig	ificance of the movement of large n or the destination of the migrants.	numbers of people to population change at	6 m
Discuss the sig	ificance of the movement of large n or the destination of the migrants.	numbers of people to population change at	6 n
Discuss the sig	ificance of the movement of large n or the destination of the migrants.	numbers of people to population change at	- 6 m
Discuss the sig	ificance of the movement of large n or the destination of the migrants.	numbers of people to population change at	- 6 m
Discuss the sig	ificance of the movement of large n or the destination of the migrants.	numbers of people to population change at	6 n

Extra space for responses Clearly number all responses in this space.

GEOGRAPHY EXAM	12	

An answer book is available from the supervisor if you need extra paper to complete your answer. Please ensure you write your **student number** in the space provided on the front cover of the answer book. **At the end of the examination, place the answer book inside the front cover of this question and answer book.**





Victorian Certificate of Education 2016

GEOGRAPHY Written examination

Friday 11 November 2016

Reading time: 3.00 pm to 3.15 pm (15 minutes) Writing time: 3.15 pm to 5.15 pm (2 hours)

DATA BOOK

Instructions

A question and answer book is provided with this data book.

Refer to the data in this book for each question as indicated in the question and answer book.

The data contained in this book is drawn from current real-world case studies.

Students are NOT permitted to bring mobile phones and/or any other unauthorised electronic devices into the examination room.

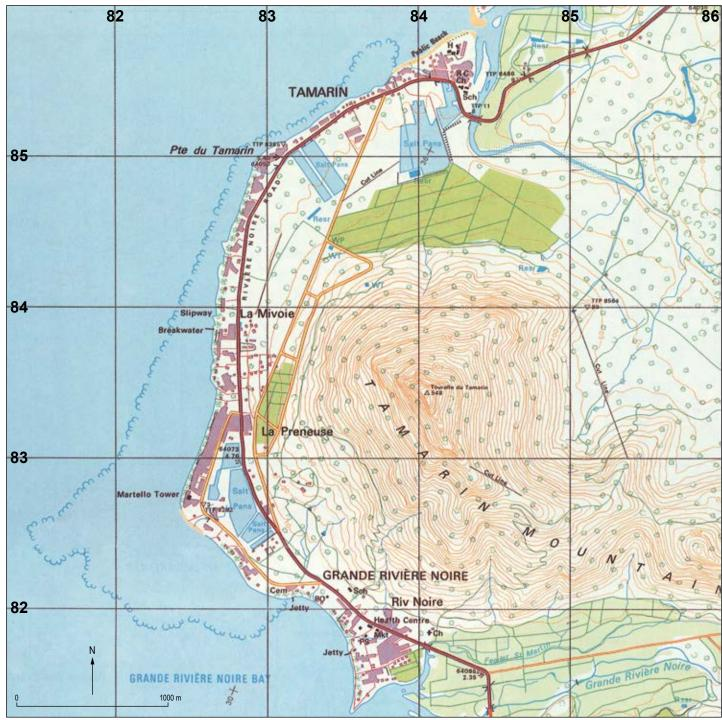



Figure 1a: Topographic map extract, Tamarin, Mauritius, 1980

Source: Government of the United Kingdom, Directorate of Overseas Surveys for the Government of Mauritius, 1980–1990, Sheet 7 – Tamarin; OS © Crown copyright 1980 CS-02583-G0B2Z3





3

Figure 1b: Satellite image, Tamarin, Mauritius, 2016

Source: © 2016 DigitalGlobe, TerraMetrics (imagery); SIO, NOAA, US Navy, NGA, GEBCO (data); © 2016 Google (map data)

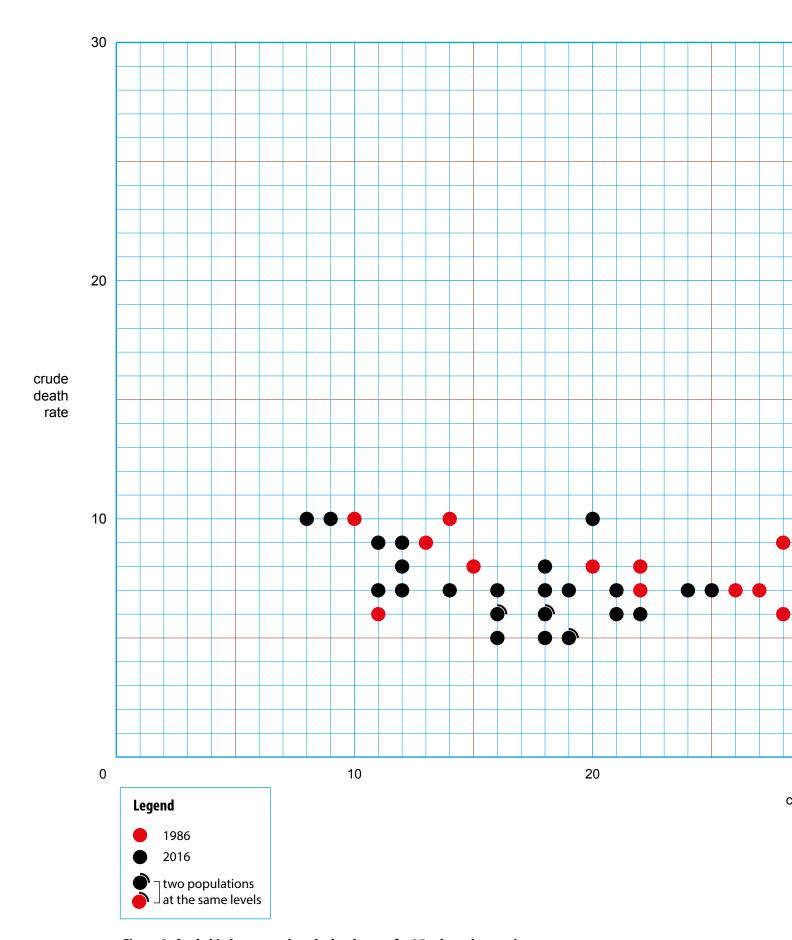
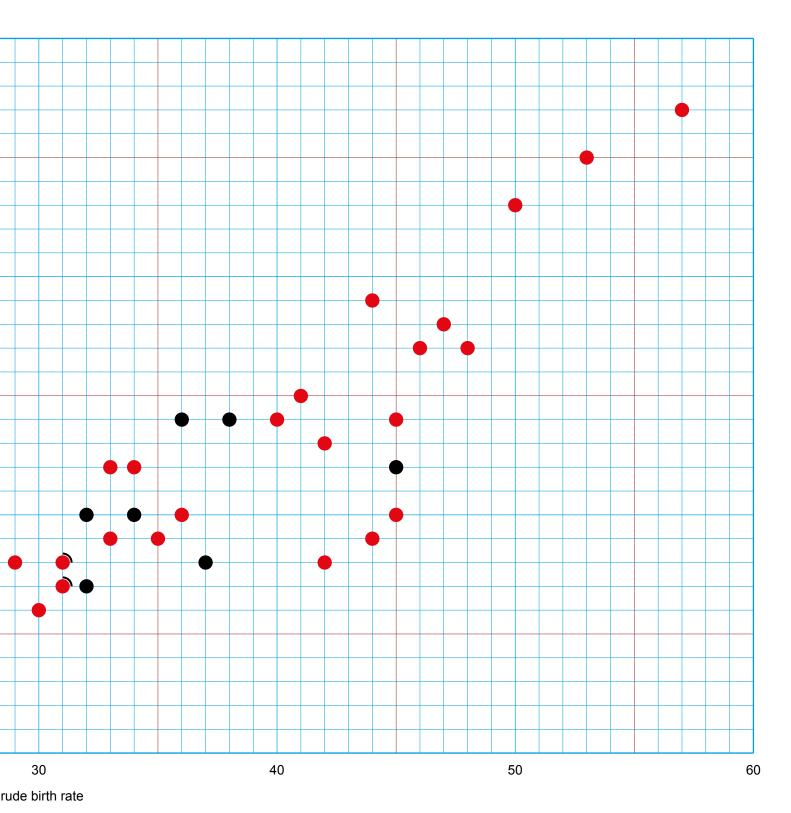


Figure 2: Crude birth rates and crude death rates for 35 selected countries



Source: US Census Bureau, International Programs, International Data Base